Arkansas State Highway and Transportation Department



American Society of Civil Engineers Fayetteville Town Center Wednesday, March 4, 2015


Arkansas Highway Commission




Tom Shueck, Little Rock



Dick Trammel, Rogers



Robert S. Moore Jr. Arkansas City



Frank Scott Little Rock



Alec Farmer Jonesboro



AHTD Quick Facts

- 3rd Largest State Agency (3,634 employees)
- Maintain 16,416 miles of highway and 7,335 bridges
- Central Offices in Little Rock; 10 Districts Statewide
- <u>Mission</u>: Provide a safe, efficient, aesthetically pleasing and environmentally sound intermodal transportation system for the user.





Highway Districts





District Headquarters

Other Programs/Activities

State Aid Programs for Cities and Counties
Game & Fish Roads
State Park Roads
Institutional Roads
Airport Access Roads
Welcome Centers & Rest Areas
Arkansas Recreational Trails
Transportation Alternatives Program





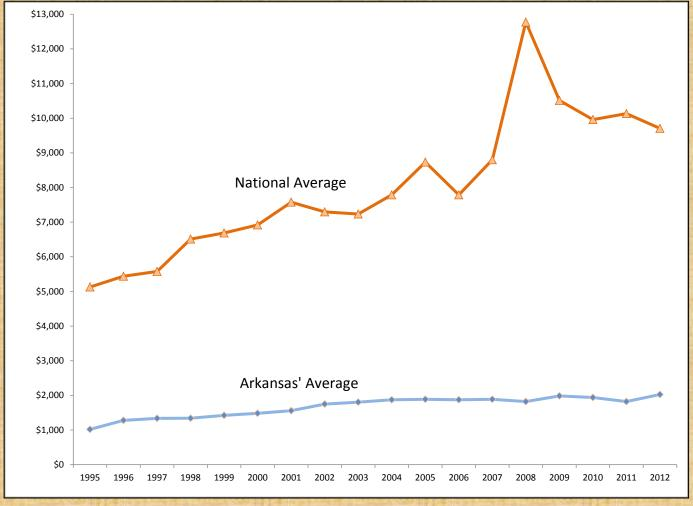
Other Programs/Activities

Arkansas Commercial Truck Safety and Education Program
Historic Bridge Program
Adopt-A-Highway Program
Litter Hotline
Public Transportation Programs
Wildflower Program
Research Grants to State Universities
Scholarships for Engineering Students





AHTD Administrative Costs Per Mile



National Average = \$9,705/mile

Surrounding States' Average = \$4,905/mile

Arkansas = \$2,024/mile

Arkansas' Rank = 48th



Employment Levels

Year	Employees
2014	3,634
2002	3,801
1992	4,016
1982	3,770
1972	3,892
1965	3,620

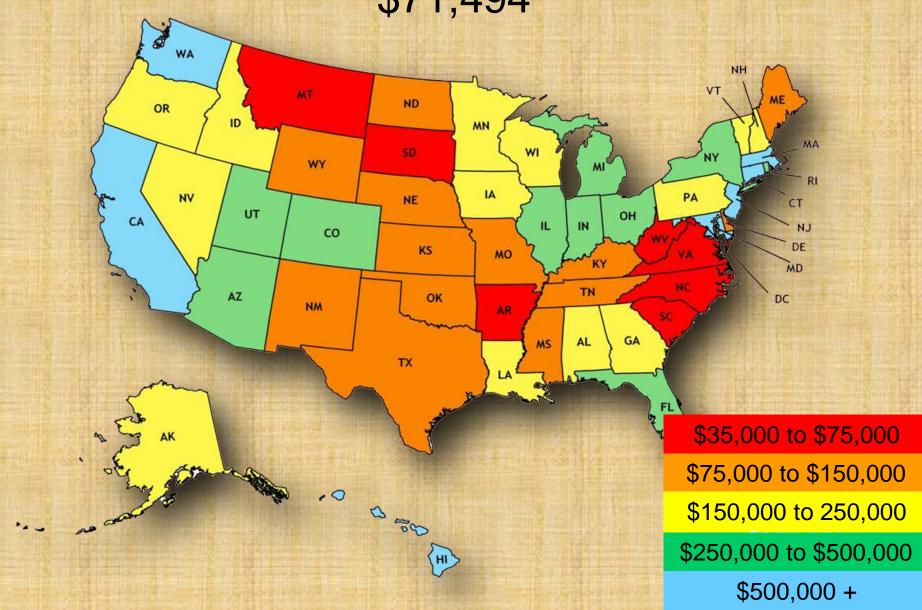




Arkansas ranks 12th in number of miles 16,416 miles WA MT ND OR ID MN WI SD WY IA NV NE UT OH CA IL NJ co DE KS MO MD TN AZ OK DC NM AR GA AL MS 0 to 8,000 8000 to 12,000 ,0 D SO 12,000 to 16,000 16,000 to 20,000

20,000 +

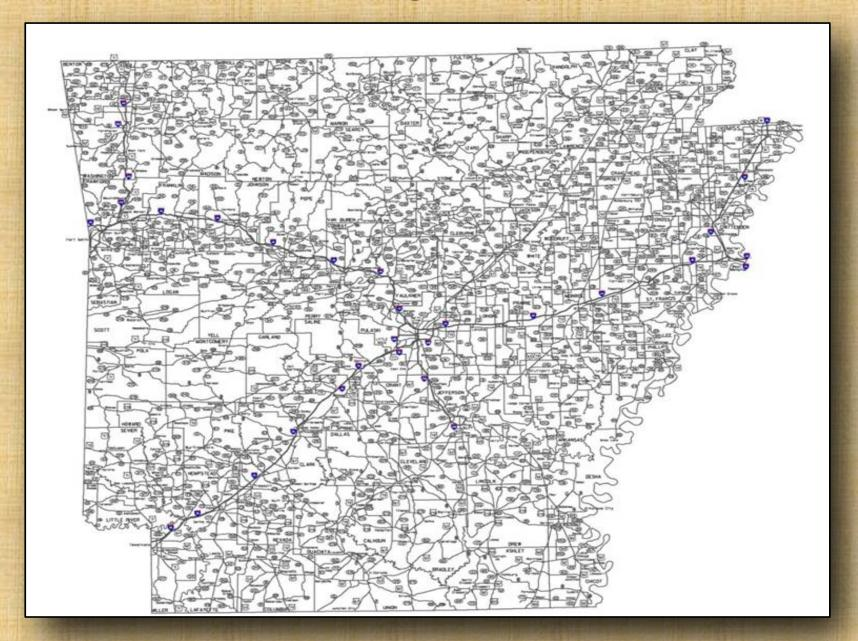
Arkansas ranks 44th in revenue per mile \$71,494



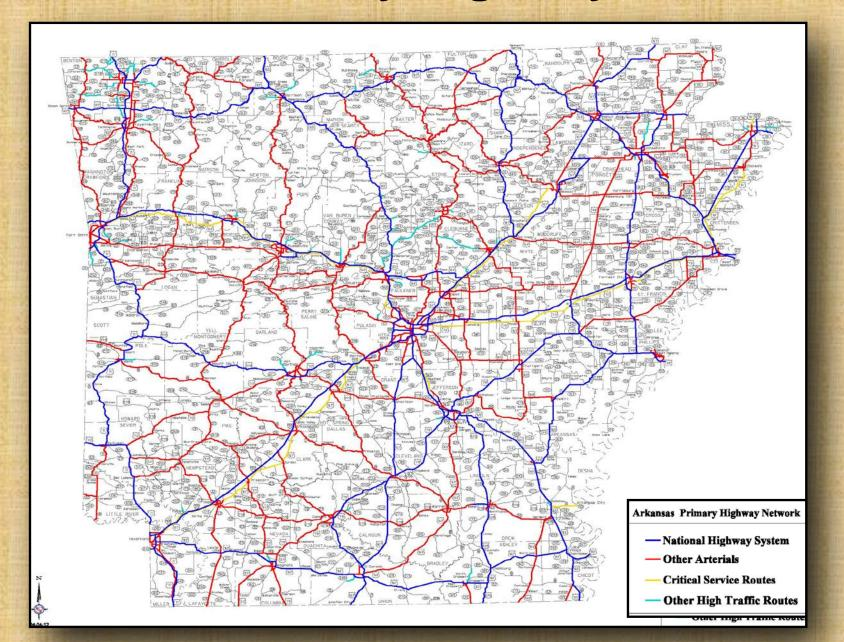
State Highway Systems

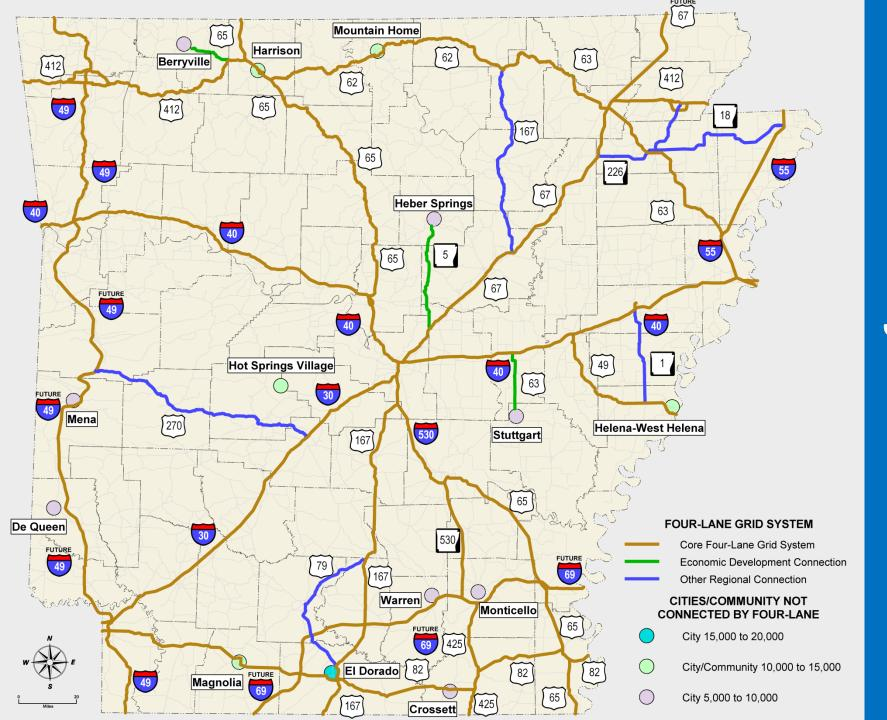
State	Mileage
Arkansas	16,416
Illinois	16,161
California	15,225
New York	15,033
Tennessee	13,793
Florida	12,084

Arkansas Highway System



Arkansas Primary Highway Network





Challenges

≥12th largest system in the country

- >44th in highway revenue per mile.
- >\$20.4 billion in needs

>\$3.6 billion in available revenue



Improvements vs. Revenues 10 Year Projection

(x \$1 million) (Revenue and Needs are in 2014	Dollar	s)
ESTIMATED FEDERAL-AID AND STATE REVENUE	\$	3,555
NEEDS		AMOUNT
PAVEMENT	\$	3,060
BRIDGES	\$	1,102
CAPACITY	\$	2,880
SAFETY	\$	700
EQUIPMENT	\$	180
FACILITIES	\$	62
ITS	\$	27
SUB-TOTAL	\$	8,011
CAPITAL IMPROVEMENT		AMOUNT
FOUR LANE GRID SYSTEM	\$	11,300
NEW LOCATION / NEW OR MODIFIED INTERCHANGES	\$	820
OTHER MAJOR WIDENING	\$	230
SUB-TOTAL	\$	12,350
GRAND TOTAL	\$	20,361
SHORTFALL	\$	(16,806)



Per Gallon Tax is primary funding source for highways

Fuel Consumption



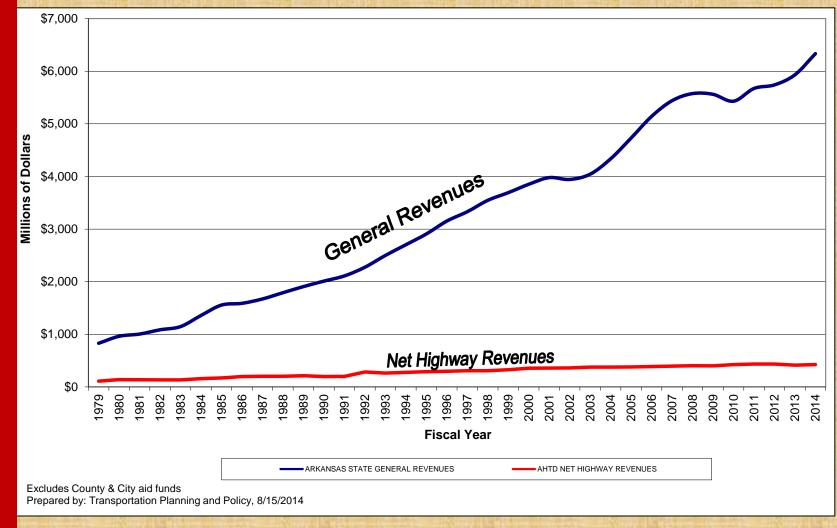
Highway Revenue from Fuel







State General Revenues vs. AHTD Net Highway Revenues







Current Hwy. Funding Sources

State

Per-Gallon Motor Fuel Taxes
Vehicle Registration Fees
License/Permit/Inspection Fees
Severance Taxes
Temporary Sales Tax Increase





Arkansas Travel Trends

2007-2014

	2007	2014	Difference
Gas & diesel	2.095	1.980	115
Consumption	billion	billion	million
Gas & diesel	\$454	\$392	\$62
Revenue	million	million	million
Miles	32.4	33.8	1.4
Traveled	billion	billion	billion



Current Highway Funding Sources Federal

Per-Gallon Motor Fuel Tax - 91%

Truck/Bus/Trailer 7%

Tires 1.0%

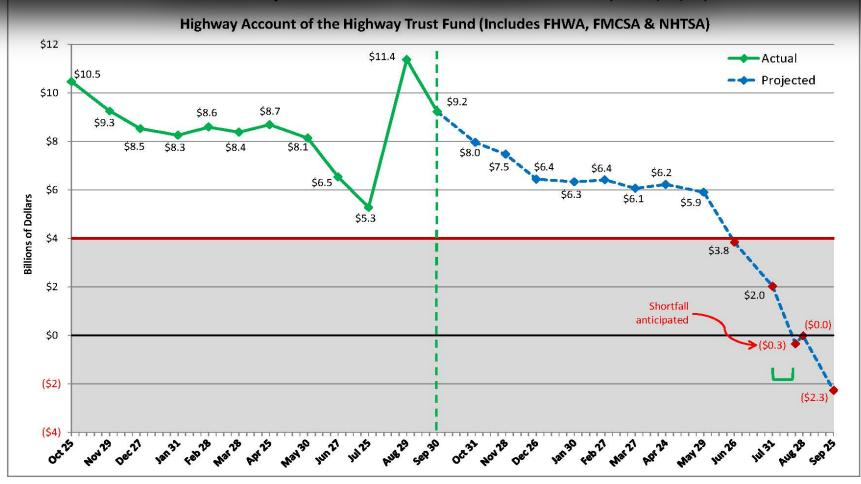
Heavy Vehicle Tax 0.1%

7%

Diesel/Spec. Fuels 25%

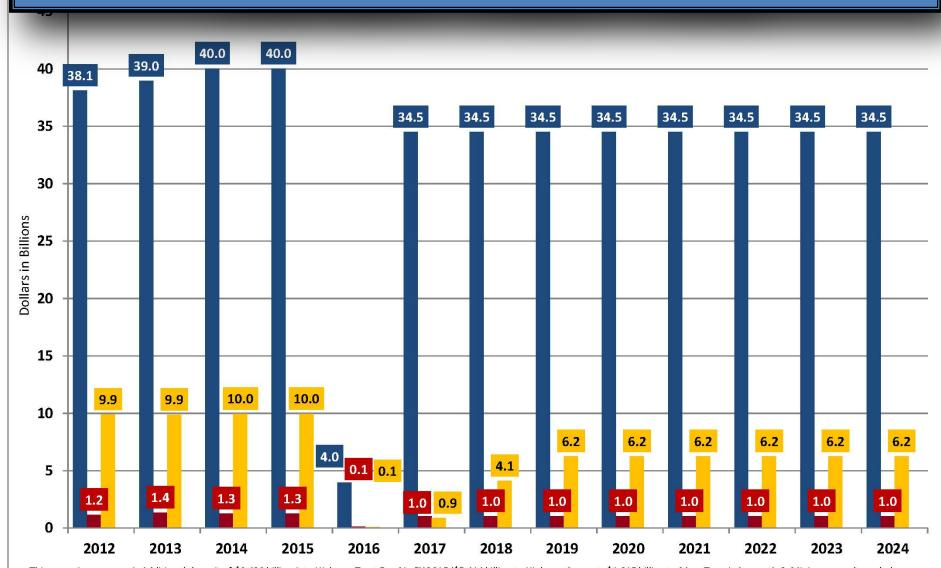
Gasoline 66%





- 1/ Graph reflects actual data through 9/30/14 and end-of-month projections for FY 2015.
- 2/ Total receipt and outlay projections are based on FY 2015 Mid-Session Review assumptions. Projected monthly receipt and outlay rates are based on historic averages.
- 3/ Range of anticipated shortfall: Green brackets denote the estimated window of when the anticipated shortfall will occur.
- 4/ The shaded area represents when the Highway Account balance drops below \$4 billion, at which point cash management procedures may become necessary.

Source: FHWA



This scenario assumes: 1. Additional deposit of \$6.429 billion into Highway Trust Fund in FY 2015 (\$5.414 billion to Highway Account; \$1.015 billion to Mass Transit Account); 2. Minimum prudence balance of \$4 billion for Highway Account and \$1 billion for Mass Transit Account maintained in all years, and; 3. Highway-to-Transit flex and highway safety obligations suspended in FY 2015.

©2014 American Association of State Highway and Transportation Officials. All Rights Reserved.

January "No Go" List					
					=
ROAD					
CLOSE		County	Route	Job Name	Estimate
	1	Lee & Phillips	1	Walnut Corner – Cypress Corner (Widening)	\$25,000,000
	4	Crawford	220	Lee Creek-East (Surfacing)	\$5,000,000
-	4	Franklin	CR 72	Cedar Creek Str. & Apprs.	\$500,000
100				Total	\$30,500,000

March "No Go" List						
ROA	District	County	Route	Job Name	Estimate	
CINC	2	Chicot	144	Hwy. 144 Strs. & Apprs.	\$2,000,000	
CLU	4	Washingto n	112	Razorback RdGarland Ave. (Widening)	\$2,500,000	
	5	Cleburne	25	Hwy. 25 Spur-Locust Grove (Passing Lanes)	\$5,000,000	
100	9	Carroll	62	Co. Rd. 704-West of Hwy. 103 South (Widening)	\$17,000,000	
-	7	Bradley	CR 2	Co. Rd. 4-Co. Rd. 134 (Surfacing)	\$1,000,000	
-34				Total	\$27,500,000	

Impacts to Arkansas

January Letting
March Letting

3 Projects Removed

5 Projects Removed

\$30.5 million

\$27.5 million

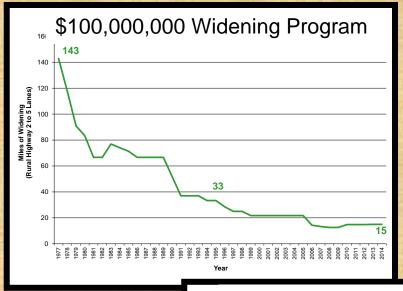


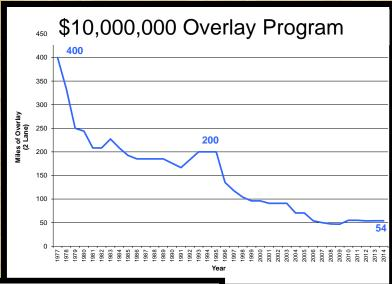
POTENTIAL RISK

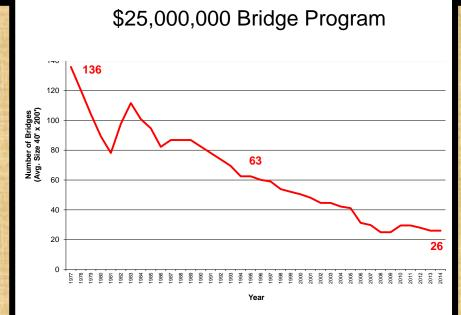
FFY 2015 120 Projects \$490 Million

FFY 2016 130 Projects \$520 Million

Challenges









Loss of Purchasing Power

1993

\$3,517

\$1.12

Description

Tuition/Fees

Per Gallon

Item

Tuition

Gas

TRANSPORTATION.ORG

2010

\$9,136

\$2.73

Variance

160%

144%

THE VOICE OF TRANSPORTATION

		•	•	
Movie	Avg. Ticket	\$4.14	\$7.89	91%
House	Median Price	\$126,500	\$221,800	75%
Bread	Per Pound	\$1.08	\$1.76	62%
Income	Median Household	\$31,272	\$49.167	57%
Stamp	1 st Class	.29¢	.44¢	52%
Beef	Per Pound	\$1.57	\$2.28	46%
Car	Avg. New Car	\$19,200	\$26,850	40%

Loss of Purchasing Power

A STATE OF THE PROPERTY OF THE PARTY OF THE	The state of the s	THE RESERVE OF THE PARTY OF THE	THE RESERVE THE PROPERTY OF THE PARTY OF THE	The second secon
Item	Description	1993	2010	Varianc
Tuition	Tuition/Fees	\$3,517	\$9,136	160%
Gas	Per Gallon	\$1.12	\$2.73	144%
Movie	Avg. Ticket	\$4.14	\$7.89	91%
House	Median Price	\$126,500	\$221,800	75%
Bread	Per Pound	\$1.08	\$1.76	62%
Income	Median Household	\$31,272	\$49.167	57%
Stamp	1 st Class	.29¢	.44¢	52%

Per Pound

Avg. New Car

Per Gallon

Beef

Car

Fed Gas

Tax

\$1.57

\$19,200

0.184

\$2.28

\$26,850

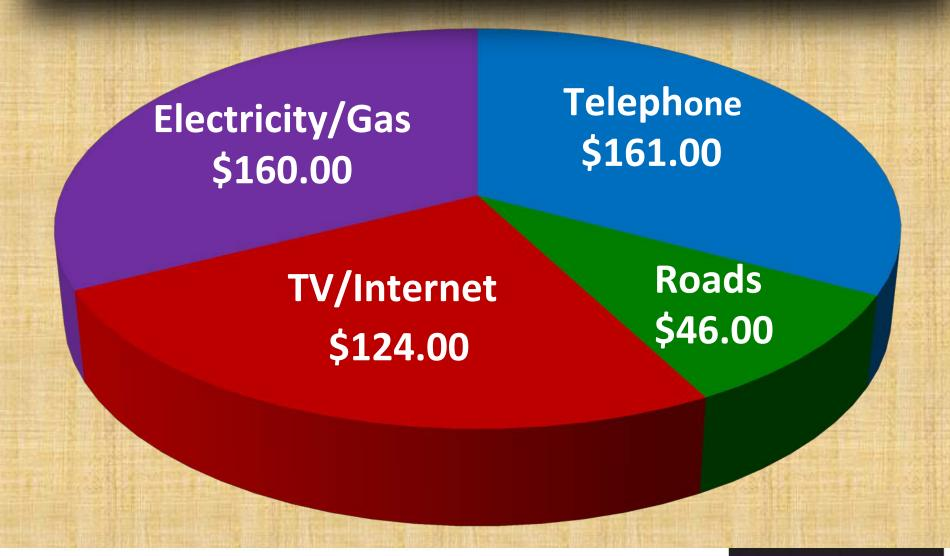
0.184

46%

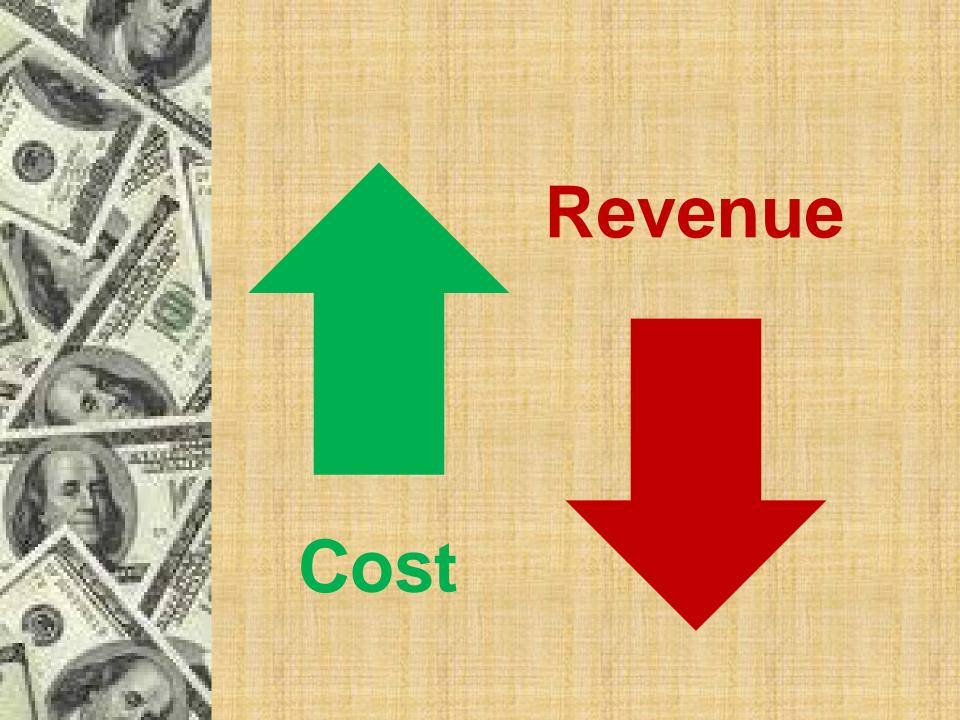
40%

0%

Average Monthly Household Expenditures





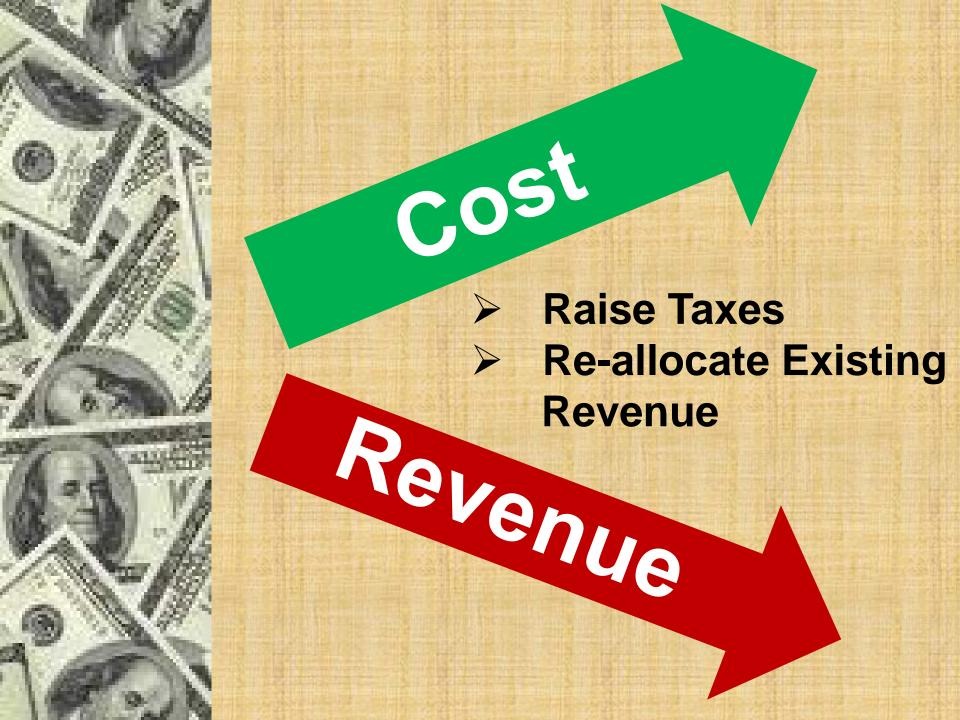




cost

How do you fill the gap?

Revenue








"....70% of our highway, road and street funding comes from a consumption based tax, while it is a national goal to reduce consumption. The trend... is simply a losing proposition.

We're moving backward."





Revenue Proposals



- Reissue De Bonds for a New Interstate Reborn Program
- Tempo de-Half Cent General Sales Tax to program Year Construction Program
- ✓ State PR Jugram for Cities
- Transfer Sales Tax on New and Used Vehicles, Auto Repair Parts and Services, Tires and Batteries









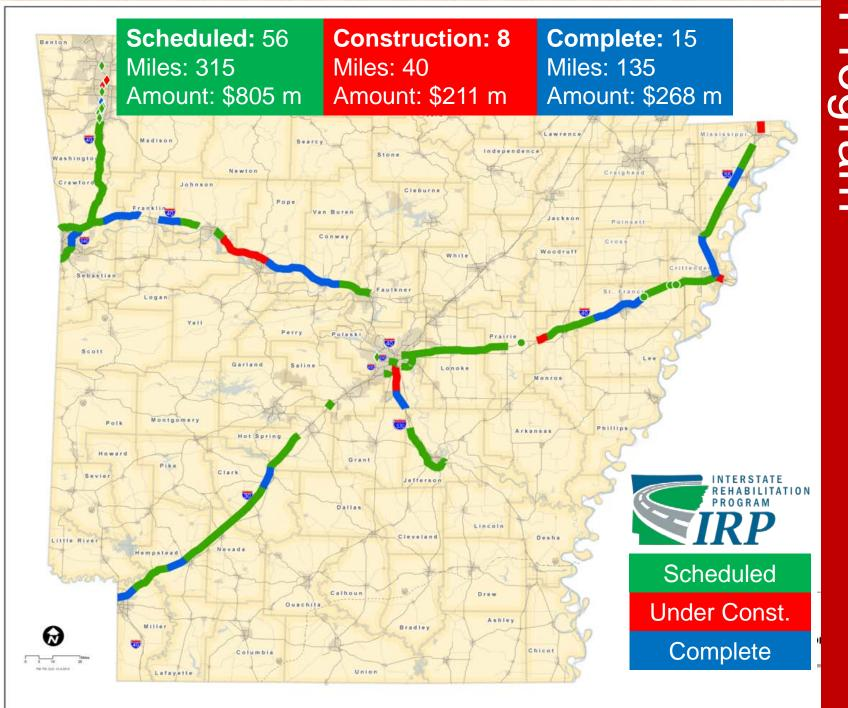


Needs vs. Revenue





Total = 630 miles 3.8%



Cleburne 64 79 Pike 27 Clark ARKANSAS 32 Scheduled 3 Under Const. 0 Complete



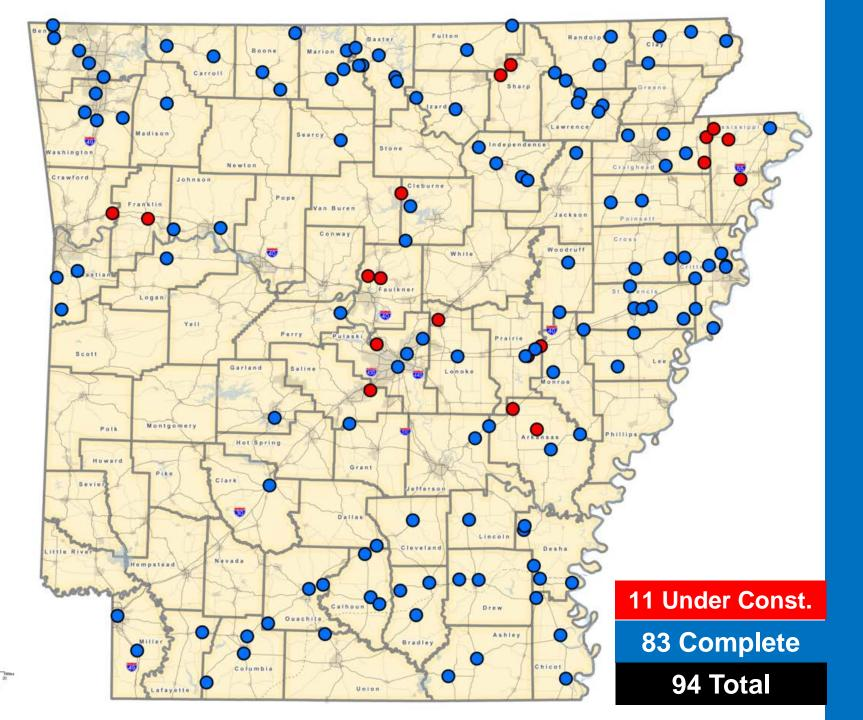
Revenue Proposals



State Aid Program for Cities

- Dedicate 1¢ Per Gallon of Existing Motor Fuel Tax
- Similar to County Aid Program
- Funds Distributed by 9-Member Panel
- Passed in 2011; Triggered by Issue #1 Vote

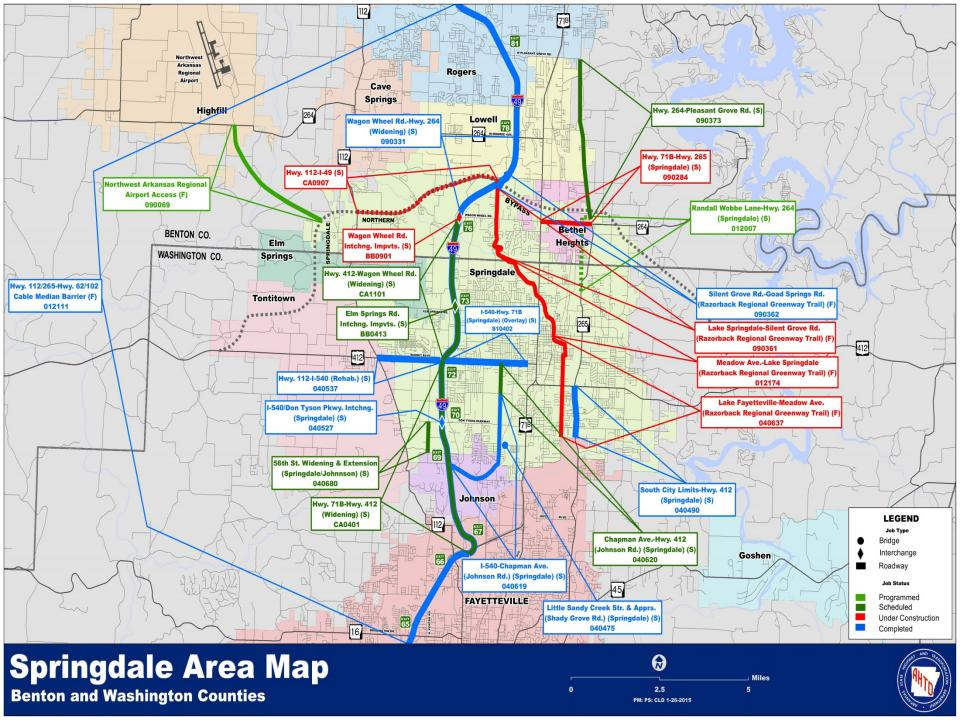
State Aid Street Program



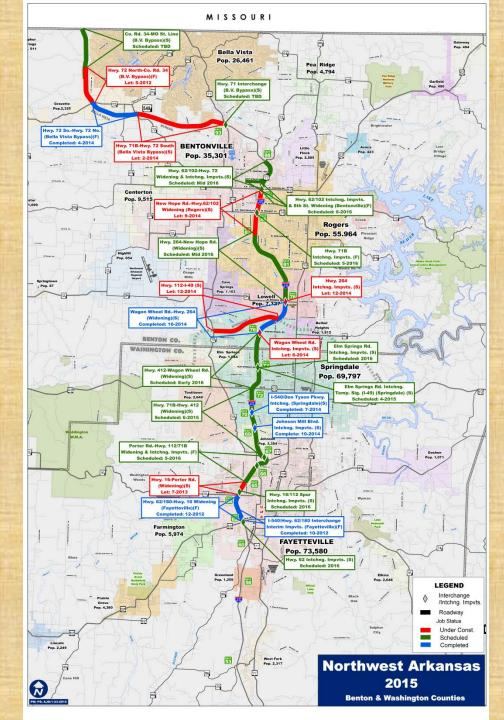
Benton & Washington County

	Projects	Miles	Cost
	Complete (Last 10 Years)	296	\$316 million
	Under Construction	52	\$349 million
The state of the s	Programmed	155	\$616 million
	Total	503	\$1,281 million

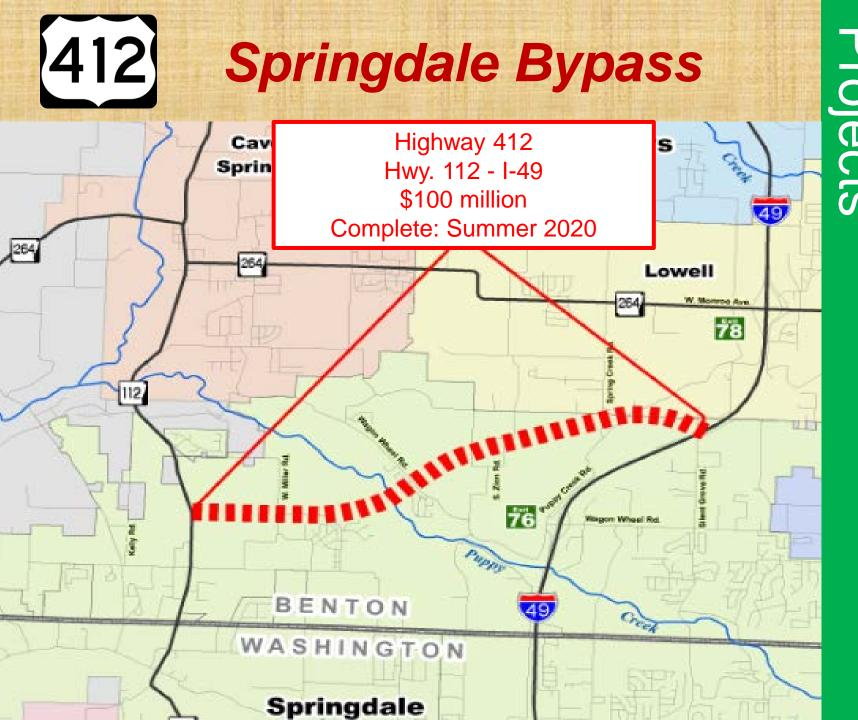




INTERSTATE 49



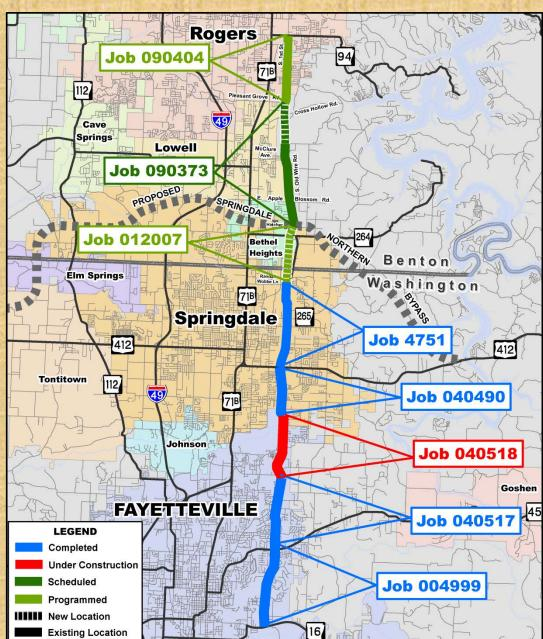
lorthwest Arkansas rojects



Northwest Arkansas Projects

Eastern North-South Corridor















Litter Hotline 866-811-1222

