Scott E. Bennett, P.E. Director of Highways and Transportation

AND

NOHWA

SASNAYAA

STATE

LR TASPORTATION

INAMISMENT

## ARKANSAS STATE HIGHWAY AND TRANSPORTATION DEPARTMENT

**Fifty for the Future** Thursday, April 21, 2016




## **History of the Department**

## Prior to 1913

"We are always yapping about the 'Good Old Days' and how we look away back and enjoy it, but I tell you there is a lot of hooey to it."

– Will Rogers





• First Commission Created

- ✓ No Highway Department
- ✓ No Highway System
- \$72,000 Total Budget
- 36,000 Miles of Public Roads
- First Gas Tax 1 cent per gallon
- State Highway System Created
- State Highway Department Created

Highway 71 near Bella Vista



Harrison 7

## **The Thirties and Forties**

# Gas Tax Raised to 6.5 cents per Gallon 1960's Before Next Increase

## • Commission Structure Changed Four More Times

Magnet Truck, Picked up an afera **9,700 Highway Miles (4,900 Paved)** metal per mile

# Too much Political Influence on Highways – Growing Discontent





## **The Fifties**



1951 - Highway Audit Commission Report

(interstate Era is available from the Department's own technical ancoonWiletsaStatetHighwayscant weight indeed (\$1800 Pavedre in conflict with the political pressures and political promises of the moment."

- 9 Legislative Acts Restructured Commission since 1913
- 1952 Mack Blackwell Amendment

Widening Hwy 67 near Malvern, 1956





## **The Sixties and Seventies**

- **No changes to Commission Structure** 
  - Department became Debt Free

South®Ter<u>Legislature transferred nearly 4,400 more miles of County</u>ell burning Roads to Highway System bonds at a ceremony in 1975.

- Department adds "Transportation" to its name Authority Expanded
- 1<sup>st</sup> State to Complete its Interstate System (1975)
- 16,000 Highway Miles (15,000 Paved)

Toad Suck Ferry on Arkansas River at Highway 60, 1970

I-430 River Bridge, 1973



## **The Eighties and Nineties**

- 1985 Rural Road Program out of the mud
- Early Retirements huge workforce turnover
- 1991 Highway Improvement Program
- 1993 Last Federal Gas Tax Increase first Scenic Byway of Arkansas.

1991 High 1999 Cast State Gast Tax Increase improve or replace approximately 560 bridges.

- 1999 Interstate Rehabilitation Program First Highway Bond Issue in 50 years
- I-540 (now I-49) and I-530 Completed
- 16,400 Highway Miles Hopper Tunnel, 1999



## **The New Millennium**

2011 – 2<sup>nd</sup> Interstate Rehabilitation Program

#### 2012 – Connecting Arkansas Program

Winter Weather in Dec 2000 and Jan 200 Governor's Working Group on Highway Funding roup





New White River Bridge on Hwy 64 at Augusta opened in 2001.



## Regional Projects Update



## **Interstate 30**



- US Highway 70 to Sevier Street
- Widening 5.24 Miles
- \$100-120 Million







## U.S. Highway 70

70

- Hot Springs to Interstate 30
- Widening 18.9 Miles
- \$75-100 Million







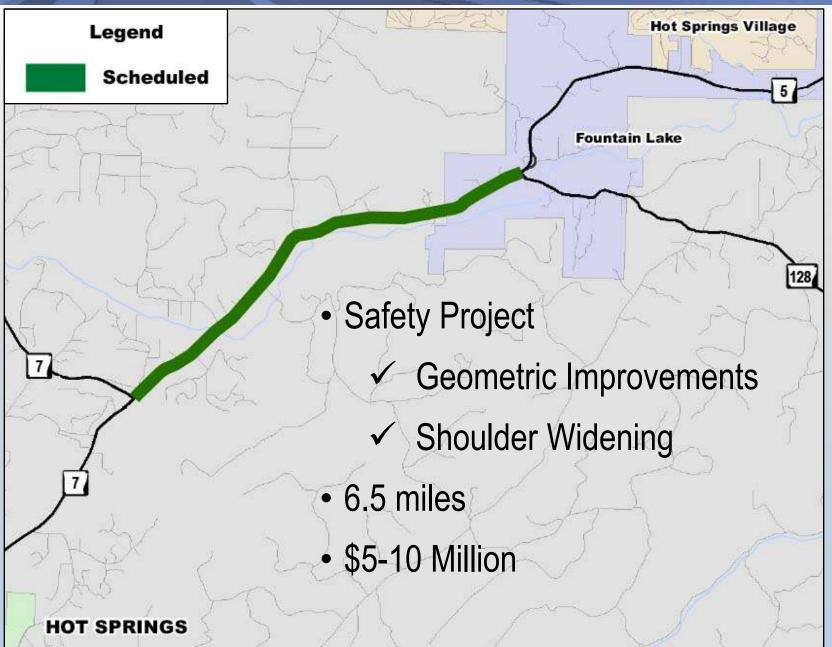
## U.S. Highway 270



Termini	Type Work	Length (miles)	Amt (x \$1 M)	Date
Montgomery Co. Ln. – East (Sel. Secs.)	Resurfacing	3.82	\$ 2.5	2019
West of Hwy. 227 – Royal (Sel. Secs.)	Resurfacing	1.67	\$ 1.1	2018
Ouachita River – Black Snake Rd.	Widening	1.89	\$ 11.1	TBD
Black Snake Rd. – Hwy. 227	Widening	1.49	\$ 10.0	2017
Hwy. 70 – Hwy. 7 (Hot Springs)	Resurfacing	3.70	\$ 1.9	2019
	Total	12.57	\$ 26.6	

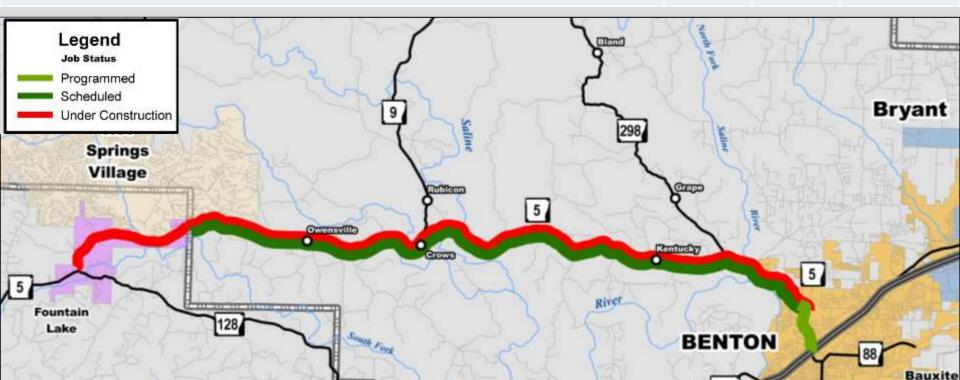


## AHID



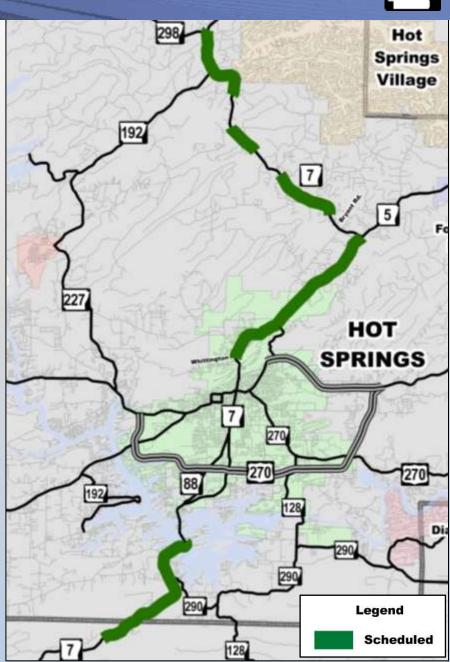


Termini	Type Work	Length (miles)	Amt (x \$1 M)	Date Sched/Let
Hwy. 128 – Benton	Safety	20.9	\$ 7.9	2/2016
Garland Co. Ln. – Benton (Sel. Secs.)	Safety	-	\$ 2.0	2017
Salt Creek Road – Benton	Widening	1.4	\$ 8.7	TBD
	Total	22.3	\$18.6	



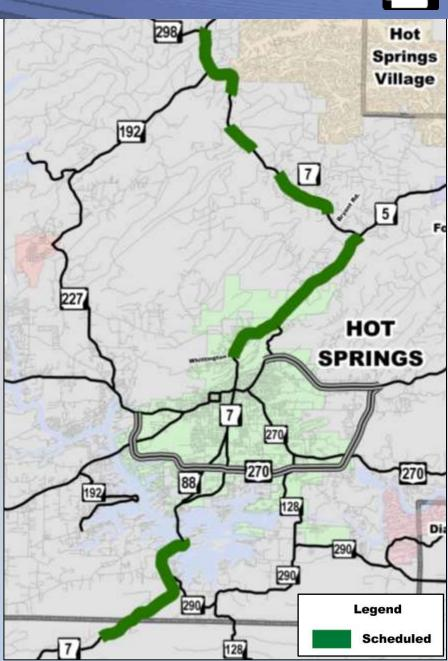


- Mitzi Parkway to Highway 290
  - ✓ Center Turn Lane
  - ✓ Replace Sorrels Creek Bridge
  - ✓ 3.8 miles / \$10-15 Million
- Highway 290 to Ouachita River Bridge
  - ✓ Widening to 5 lanes
  - ✓ 1.7 miles / \$10-15 Million





- Hot Springs to Highway 5 (Phase I)
  - ✓ Capacity/Safety
     Improvements
  - ✓ 6.2 miles / \$10 Million
- Bryant Road to Highway 298 W
  - Capacity/Safety
     Improvements
  - ✓ 6.3 miles / \$10-15 Million
- Grand Total
  - ✓ 18 miles / \$40-55 Million





- Highway 88 Widening / Highway 7 South to Highway 7 North
- Replacing Stokes Creek Bridge on Michael Street
- Highway 128 Widening / Highway 270 to Highway 270B





## Partnering

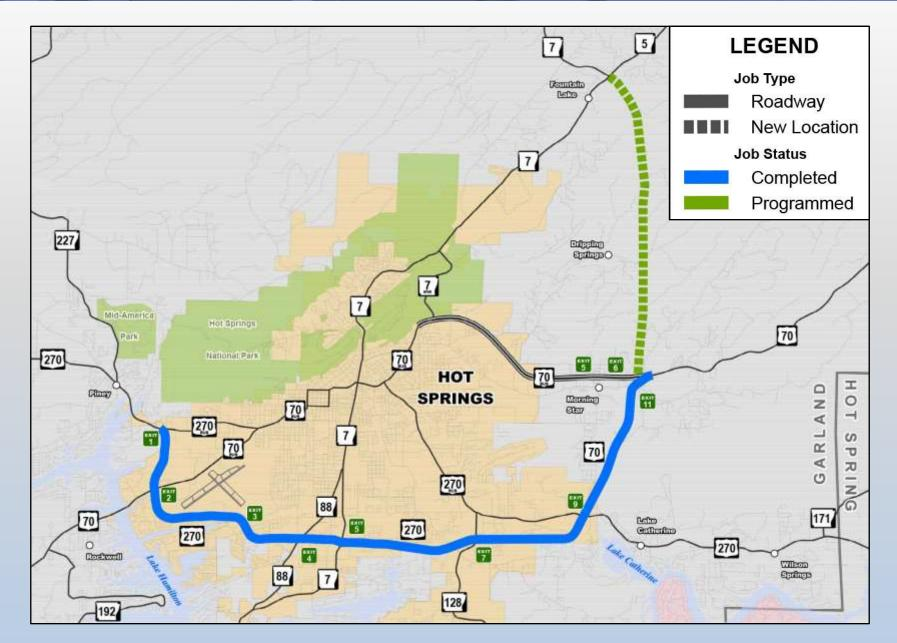


#### **MLK Expressway Extension**





## **MLK Expressway Extension**





## Partnering Program

Northwest		Let to Contract	Scheduled	Total
	Projects	22	8	29
	Total Cost	\$208,180,434	\$214,276,150	\$422,456,583
	Local Contribution	\$90,104,455	\$65,328,212	\$155,432,667
	Contribution %			37%
Central		Let to Contract	Scheduled	Total
	Projects	14	2	16
	Total Cost	\$157,811,743	\$27,224,000	\$185,035,743
	Local Contribution	\$45,268,054	\$11,500,00	\$56,768,054
	Contribution %			31%
Other		Let to Contract	Scheduled	Total
	Projects	12	3	15
	Total Cost	\$100,449,334	\$64,815,119	\$165,264,453
	Local Contribution	\$21,459,432	\$12,839,184	\$34,298,616
	Contribution %			21%



- Hot Springs Partnering Projects
   ✓ Highway 88 (Higdon Ferry Road)
  - Highway 7 South Highway 7 North

Partner	Number of Projects	Total Project Cost	Total Local Contribution	Contribution Percent
Bentonville	6	\$97,171,989	\$67,253,677	69%
Rogers	5	\$52,624,526	\$28,776,050	55%
Springdale	4	\$63,565,655	\$23,839,925	38%
Fayetteville	9	\$146,008,819	\$23,605,221	16%
Conway	3	\$45,764,550	\$20,039,190	44%
Cabot	2	\$22,932,315	\$9,858,723	43%
Hot Springs	4	\$25,748,021	\$8,231,531	32%
Fort Smith	2	\$14,608,989	\$7,329,901	50%
Siloam Springs	2	\$16,254,223	\$2,900,000	18%



- ArkansasHighways.com
- ConnectingArkansasProgram.com
- Vimeo.com/AHTD
- IDriveArkansas.com

**OAHTD** 

• Twitter.com @AHTD









## **Questions?**